
Touch the water Neptune project 2007



Group 4

Conifer tree





• Located on the right side of the Danube, between the Elisabeth and Petöfi bridges.

Location of project sites




Current situation: Little open green space



Poor access due to flooding



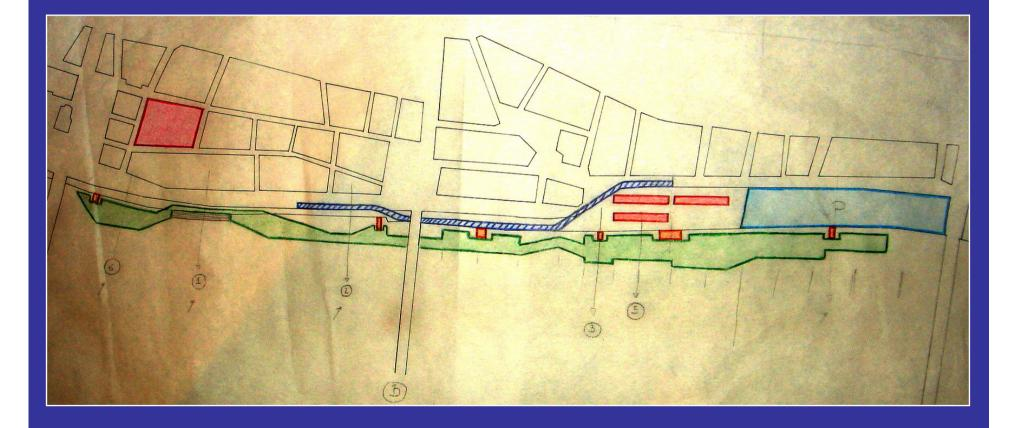
Undeveloped warehouse area




Poor parking





Plan of our designs



Floating platform

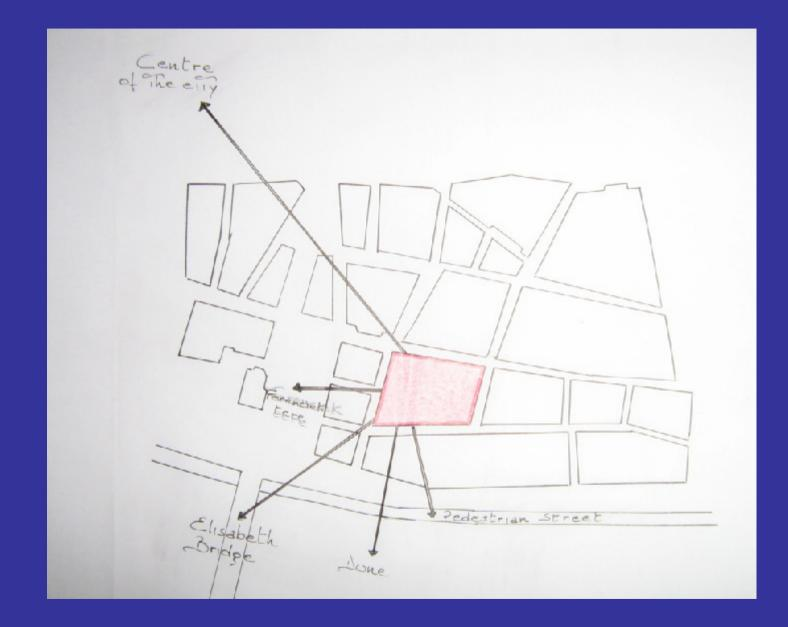




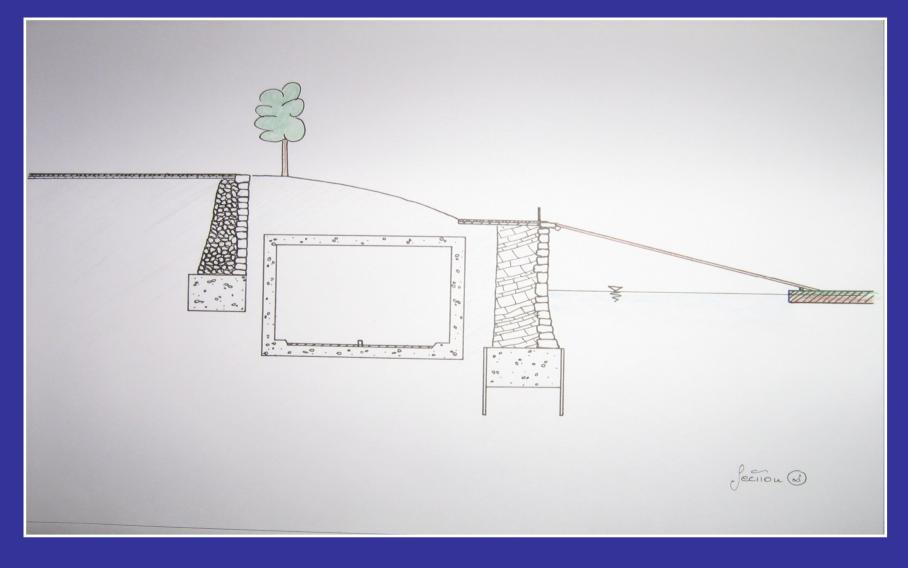




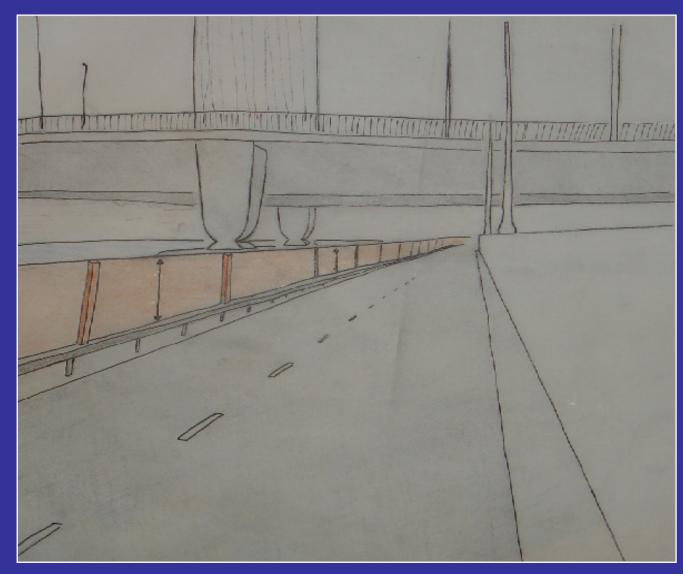





Reconstructing the transport on the side of the river



Road under Elisabeth bridge down town




New functions for the warehouses



Improved public spaces and connections





Planting to improve green areas

• Trees on paths



• Political habitat creation



• Introduce nationally recognised plant species.

Carolina anemone



Habitat creation to improve quality of life

Introducing rare species of plants and animals

Educate tourists about local nature



Tourist

 Green areas and connections to the river improve the city's beauty

Conclusions

- Improve quality of life with green areas and public access.
- Solve the flooding problems to reduce congestion.
- Solve the parking problems in a green way.
- Improve the warehouses for public use.

Questions?